10 Location	Description	How many signs	Easting Northing
1 Bridge Street	Between Corporation Street and Millsands	1	435481 388047
2 Broad Lane	Between Siver Street Headand White Croft	2	435174 387618
3 Broad Street	Between Park Square and Bard Street	2	436117 387531
4 Brook Hill	Between Upper Hanover Street and St George's Close	2	434478 387360
5 Broomspring Lane	Between Upper Hanover Street and Gell Street	2	434446 386911
6 Duke Street	Between Park Square and Crown Place	1	436096 387443
7 Eyre Street	Between St Mary's Road and Cumberland Street	1	43S137 386421
8 Eyre Street	Between St Mary's Road and Cumberland Street	1	435137 386436
9 Favell Road	Between Brook Hill and Leavy Greave Road	2	434346 <u>387343</u>
10 Fornham Street	Between St Mary's Road and Leadmill Street	2	435666 386534
11 Furnace Hill	Between Scotland Street and Trinity Street	1	435085 3877SS
12 Furnival Road	Between Exchange Street and Derek Dooley Way	2	435961 387735
13 Garden Street	Between Solly Street and Broad Lane	2	435001 387537
14 Gibraltar Street	Between Shalesmoor and Furnace Hill	2	435221 387901
15 Glossop Road	Between Upper Hanover Street and Wilkinson Lane	2	434452 387154
16 Holl is Croft	BetweenSolly Street and Tenter Street	4	435067 387585
17 Hounsfield Lane	Between Hounsfield Road and Leavy Greave	1	434348 <u>387200</u>
18 Hounsfield Road	Between Glossop Road and Hounsfield Lane	2	434384 387180
19 Leavy Greave Road	Between Upper Hanover Street and Gell Street	2	434461 387265
20 Mary Street	Between St Mary's Road and Shoreham Street	2	435309 386406
21 Matilda Street	Between St Mary's Road and Shoreham Street	2	435647 386516
22 Moore Street	Between St Mary's Gate and Young Street	2	434816 386543
23 Nursery Street	Between Bridgehouses and SpitalfIlds	2	435562 388105
24 Plum Lane	From corporation Street	2	435420 387973
25 Plum Street	From Corporation Street	1	435387 387910
26 Queen Street	Between West Bar Green and Silver Street	2	435263 387661
27 Scotland Street	Between Edward Street and Snow Lane	2	434996 387763
28 Scotland Street	Between West Bar Green and Lambert Street	2	43S204 387691
29 Sheffield Parkway	Between Derek Dooley Way and Park Square	2	436084 387570
30 Shoreham Street	Between St Mary' s Road and Mary Street	2	435500 386481
31 Siddall Street	Between Broad Lane and Solly Street	2	434638 387405
32 South Lane	Between St Mary's Gate and Young Street	2	434962 386409
33 Snow Lane	Between Scotland Street and Smithfield	1	435054 387760
34 Spring Street	Between Corporation Street and Workhouse Lane	1	435372 387853
35 St George's Close	Between Brook Hill and Brook Lane	1	434486 387369
36 West Bar	Bet ween Tenter Street anct Paradise Street	2	43S348 387750
37 West Bar	Between West Bar Green and Lambert Street	2	43S297 387801
38 White Croft	Between Solly Street and Tenter Street	1	435131 387\$89
39 Wicker	Between Derek Dooley Way and Willey Street	2	435839 387936
40 Wicker Lane	Between Derek Dooley Way and Wicker Lane	2	435848 388047
41 Division Street	Between Cambridge Street and Backfields	1	435167 387170

SHEFFIELD CITY CENTRE

CONTROLLED PARKING ZONE

Bridge Street





Tenter Street near to its junction with Solly Street






Broad Street – Approach to Park Square Roundabout







Brook Hill near its junction with St Georges Close





Sign Number 5 Broomspring Lane at its junction with Hanover Way











Sign Number 07 & 08

Eyre Street near the entrance/egress to Staples car park







Sign Number 9 Favell Road at its junction with Western Bank








Sign 10 Leadmill Road at its junction with St Mary's Road







Sign 11 Furnace Hill at the junction with Scotland Street





Sign 12 Furnival Road







Garden Street neat its junction with Broad Lane







Gibraltar Street – Approach from Shalesmoor







Glossop Road between Upper Hanover Street & Gell Street





Sign 16 Hollis Croft outside Sytner garage workshop entrance





Sign 17 Hounsfield Lane at its junction with Hounsfield Road





Hounsfield Road near its junction with Glossop Road





Leavygreave Road between Upper Hanover Street & Gell Street.







Mary Street at its junction with St Mary's Road







Matilda Street at its junction with St Mary's Road






Moore Street between Roundabout and Young Street



Nursery Street – Exit from Bridgehouses







Sign Number 25 Plum Lane





Sign 25 Plum Street



Sign 26 Queen Street







Sign Number 28 Scotland Street between Edward Street and Snow Lane



Sign Number 28 Scotland Street between West Bar Green and Lambert Street





Sign 29 Sheffield Parkway – Approach to Park Square







Sign 30 Shoreham Street between St Mary's Road and Mary Street








Sign 31 Siddall Street at its junction with Broad Lane







Sign 32 South Lane between St Mary's Lane and Young Street







Sign 33 Snow Lane at its junction with Scotland Street





Sign Number 34

Spring Street





Sign Number 35

St Georges Close at its junction with Brook Hill





Sign Number 36

West Bar







Sign Number 37 West Bar





Sign 38 White Croft at its junction with Tenter Street



Sign 39 The Wicker









Sign Number 40 Wicker Lane





Sign Number 41 Division Street

